

A TRANSIT MASTER PLAN FOR RHODE ISLAND

Overview of Scenarios










RI TRANSIT MASTER PLAN SCOPE



What is Rhode Island's transit vision?

What investments will enable the vision to be achieved?

How can existing funding be maximized?

What are new funding opportunities?

What policies are needed to ensure success?









BETTER TRANSIT @ @ © BETTER RHODE ISLAND

GOALS

Make transit attractive and compelling

Connect people to life's activities


Grow the economy and improve quality of life

Ensure financial and environmental sustainability

































BETTER TRANSIT @000 BETTER RHODE ISLAND

www. Transit Forward RI .com



popup comments and ideas

online comments

transit talks, municipal and stakeholder meetings

workshops



















SCENARIOS





THREE SCENARIOS

Scenario 1: Address Most Pressing Needs

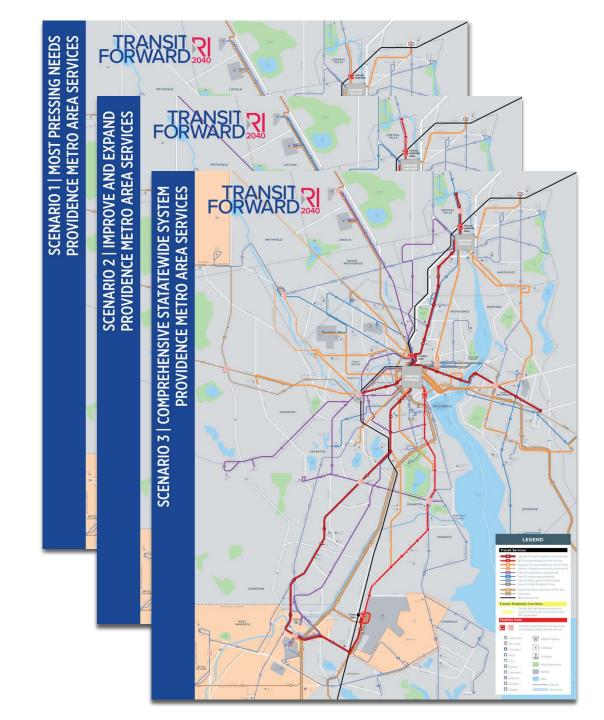
Focused on addressing largest gaps between provided service and customer demand

Scenario 2: Improve & Expand Transit

Take transit steps further to make it more compelling

Scenario 3: Comprehensive Statewide Network

Develops a robust transit services in all parts of the state where there is transit demand











SCENARIOS

What They Are Intended to Do:

- Give a sense of what can happen at varying levels of investment, and where
- Continue public discussion
- Broaden discussion to other policy decisions
- Move toward a more seamless system

What They Are Not Intended to Do:

- Offer a forced choice among scenarios
- Represent packages that must be chosen or implemented in total (instead possible to pick and choose)









MAJOR DIFFERENCES BY SCENARIO

	Scenario 1	Scenario 2	Scenario 3
Light Rail	-	-	2 lines
Bus Rapid Transit	-	3 lines	1 line
Rapid Bus	7 routes	7 routes	11 routes
Frequent Transit Network	9 routes	14 routes	21 routes
More Frequent Service for Longer Hours	Meet service guidelines	Additional increases	Major increases
More Frequent Commuter Rail Service	30 mins peak/ 60 mins off-peak	15 mins peak/ 30 mins off-peak	15 mins peak/ 30 mins off-peak
Faster Commuter Rail Service	<60 mins to Boston	<60 mins to Boston	<60 mins to Boston
Regional Rapid Bus	2 routes	4 routes	4 routes
Express & Commuter Routes	9 routes	8 routes	8 routes
Mobility Hubs	8 regional 6 community	8 regional 12 community	9 regional 39 community







SCENARIO 1: ADDRESS MOST PRESSING NEEDS





S1: HIGH CAPACITY TRANSIT

O LRT Lines

O BRT Routes

7 Rapid Bus Routes

R-Line extended to Central Falls

1 Hope -Eddy

20 Elmwood -TF Green

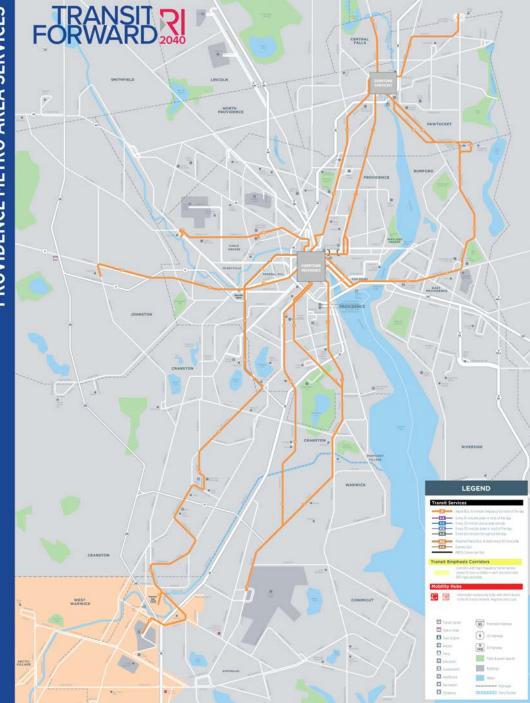
21 Reservoir - Garden City

28 Broadway - Hartford

56 Chalkstone Ave

78 Beverage Hill -E Providence









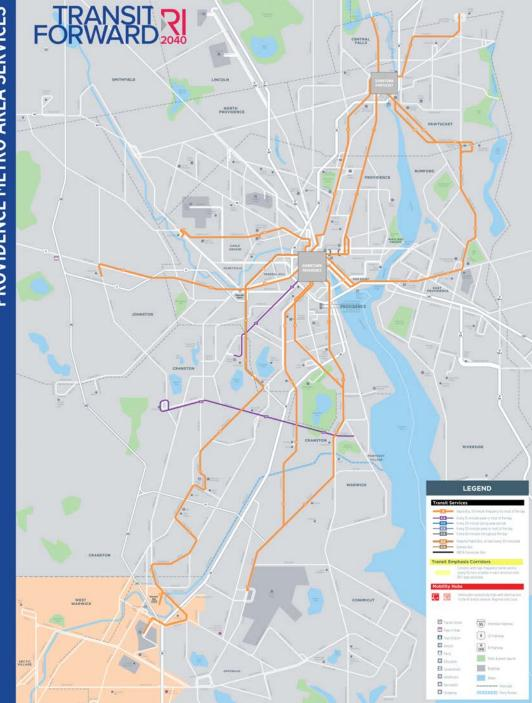




S1: FREQUENT TRANSIT NETWORK

- 9 Total Routes
 - 7 Rapid Bus Routes
 - 2 Frequent Local Routes









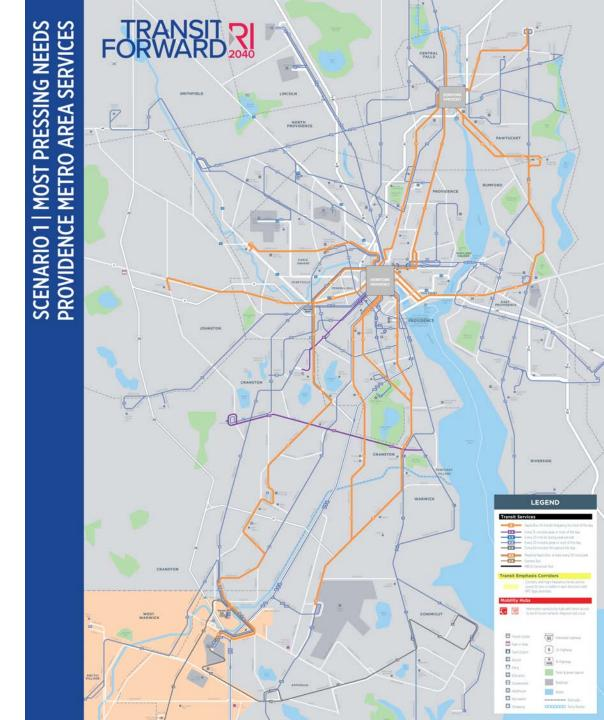




S1: MORE FREQUENT SERVICE FOR LONGER HOURS

More frequent service for longer hours Modest improvements

Upgrade all routes to meet existing service guidelines









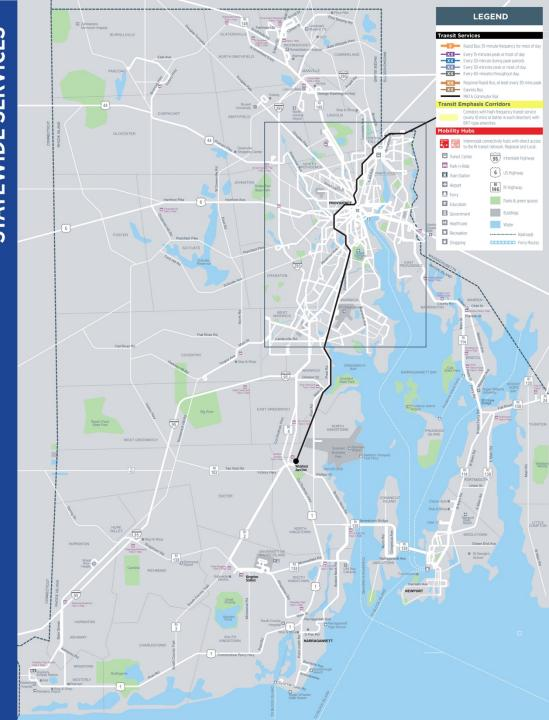


S1: COMMUTER RAIL

Faster service to Boston

- Combination of measures to reduce
- Providence-Boston travel times to less than 60 minutes, which could include:
- High level platforms and level boarding
- All door boarding and alighting
- Use of DMUs or EMUs
- Express trains

SCENARIO 1 | MOS











S1: COMMUTER RAIL

More frequent service to Boston

Weekday service:

Every 30 minutes peak/60 minutes off-peak to all stations except Wickford Junction

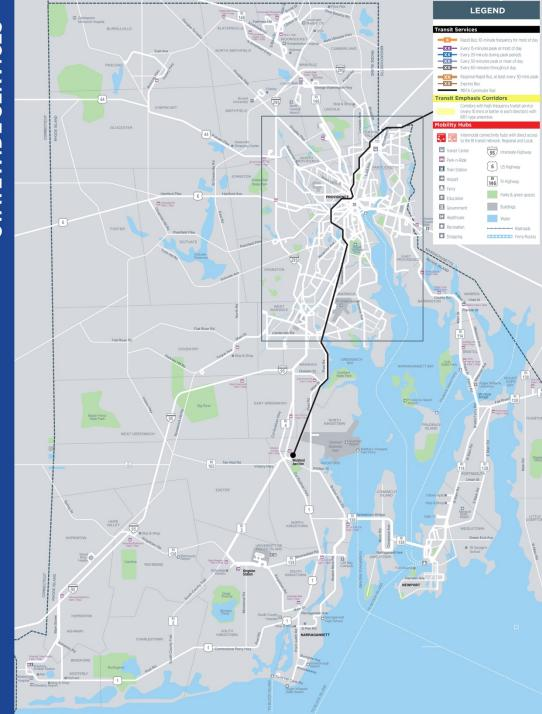
10 round trips per day to Wickford Junction

Weekend Service to TF Green

Cross-honor fares with Amtrak to provide more frequent service

New Amtrak Station at TF Green













S1: REGIONAL RAPID BUS & EXPRESS ROUTES

Regional Rapid Bus

2 routes:

54 Providence - Woonsocket

60 Providence - Newport

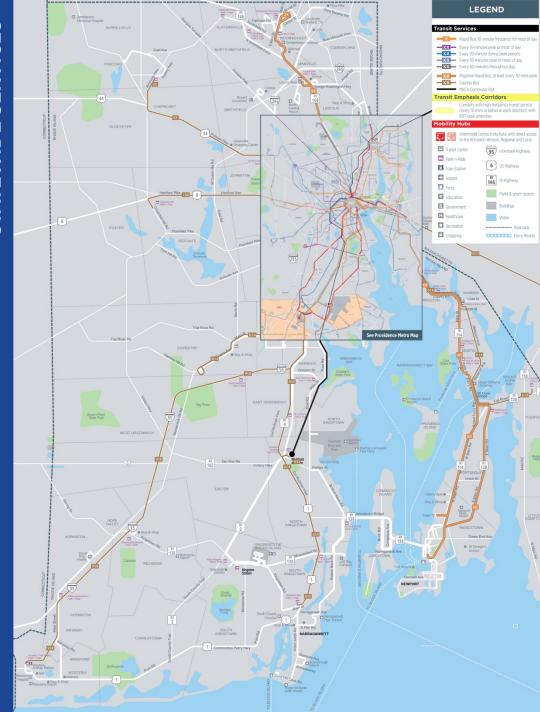
Express Bus

Minimum of three AM inbound and three PM outbound trips

Bus on shoulder operations where possible with only minor roadway changes

New route: N14 Coventry-Providence













S1: MOBILITY HUBS

14 mobility hubs

8 regional hubs

Providence/Kennedy Plaza

Providence/Providence Station

Providence/Jewelry District

Pawtucket/Downtown

Woonsocket/Downtown

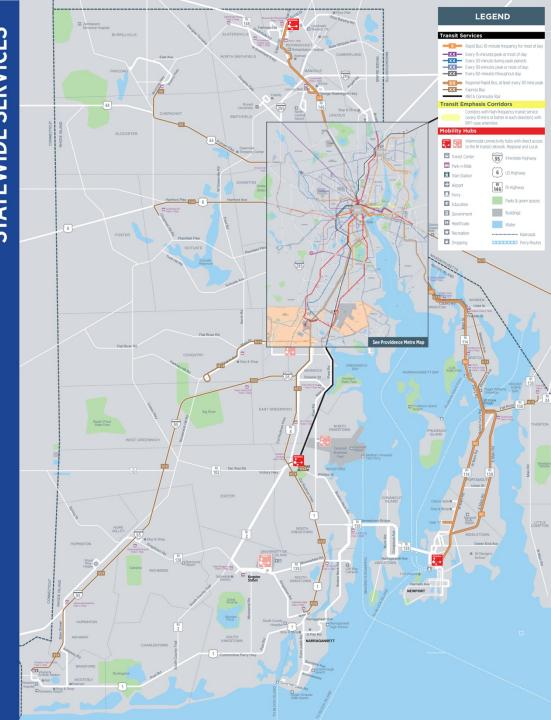
Warwick/CCRI

Newport/Gateway Center

North Kingstown/Wickford Junction

6 community hubs

SCENARIO 1







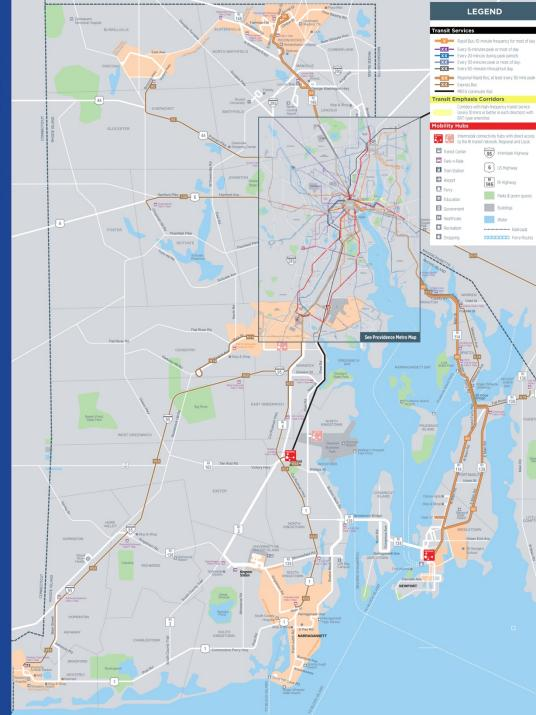




S1: FLEX ZONES

App-based reservation and fare payment Expand capacity of existing services to accommodate demand











SCENARIO 2: IMPROVE AND EXPAND TRANSIT SERVICE





S2: HIGH CAPACITY TRANSIT

O LRT Lines

3 BRT Routes

N2 Olneyville Square -East Providence

N3 Central Falls-TF Green via Eddy

N4 Providence -TF Green via CCRI/Warwick

7 Rapid Bus Routes

Southern part of R-Line

1 Hope - Eddy

17 Dyer - Pocasset

20 Elmwood Ave

28 Broadway - Hartford

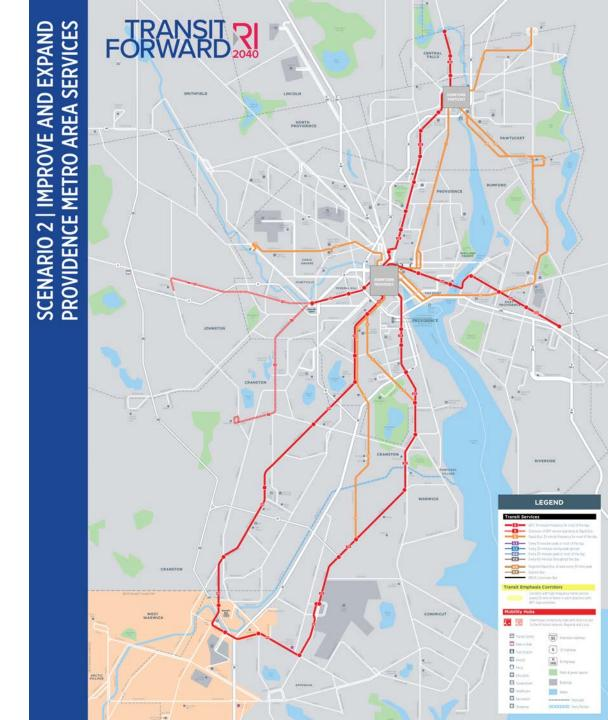
56 Chalkstone Ave

78 Beverage Hill - East Providence









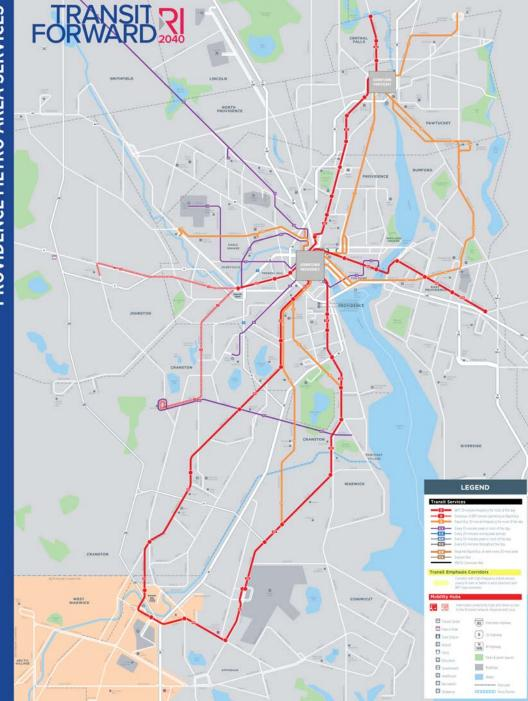


S2: FREQUENT TRANSIT NETWORK

14 Total Routes

- 3 BRT lines
- 7 Rapid Bus Routes
- 4 Frequent Local Routes













S2: MORE FREQUENT SERVICE FOR LONGER HOURS

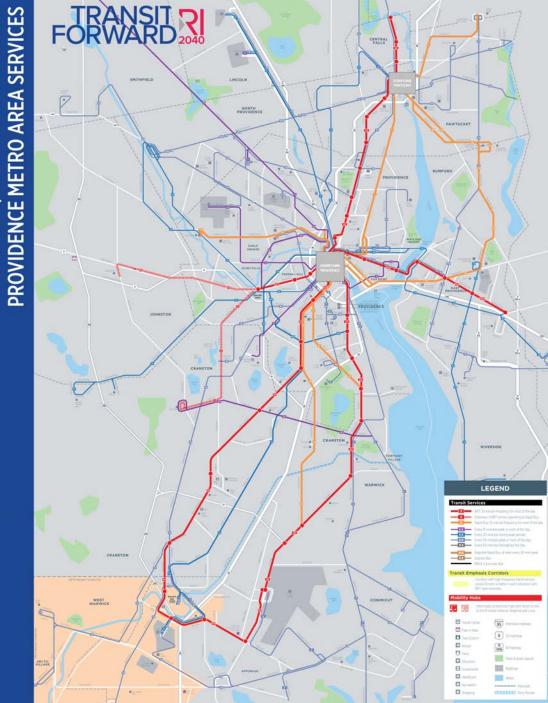
Increase service on local routes:

Moderate increases in frequency

Moderate increase in spans

Weekend service on all local routes











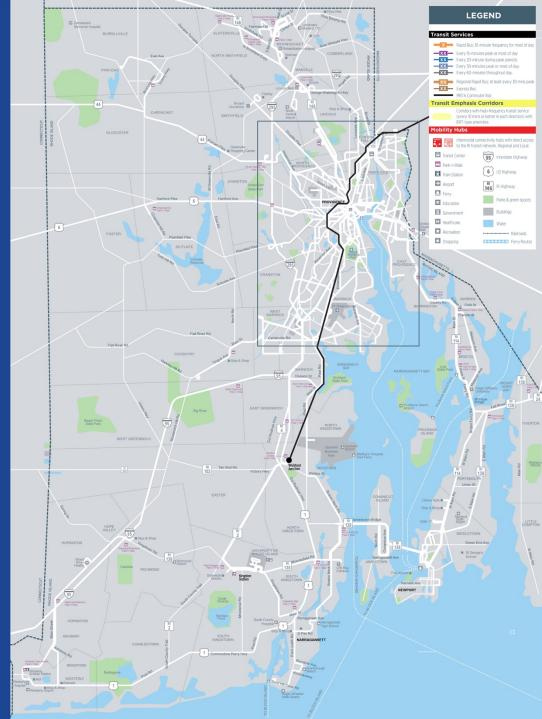


S2: COMMUTER RAIL

Faster service to Boston

- Same as Scenario 1
- Combination of measures to reduce
- Providence-Boston travel times to less than 60 minutes, which could include:
 - High level platforms and level boarding
 - All door boarding and alighting
 - Use of DMUs or EMUs
 - Express trains













S2: COMMUTER RAIL

More frequent service to Boston

Weekday service:

Every 15 mins all day to Providence Station

Every 30 minutes peak/60 minutes off-peak to all other stations except Wickford Junction

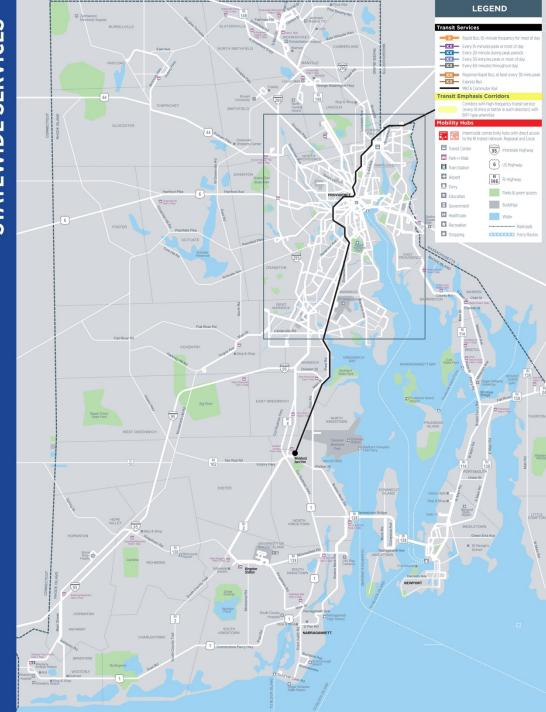
10 round trips per day to Wickford Junction

Weekend Service to TF Green

Cross-honor fare with Amtrak to provide more frequent service

New Amtrak Station at TF Green













S2: REGIONAL RAPID BUS & EXPRESS ROUTES

Regional Rapid Bus

4 routes:

14 West Bay

54 Lincoln - Woonsocket

60 Providence – Newport

66 URI - Galilee

Express Bus

Minimum of four AM inbound trips, four PM outbound trips, and one midday round trip

Bus on shoulder operations where possible with only moderate roadway changes

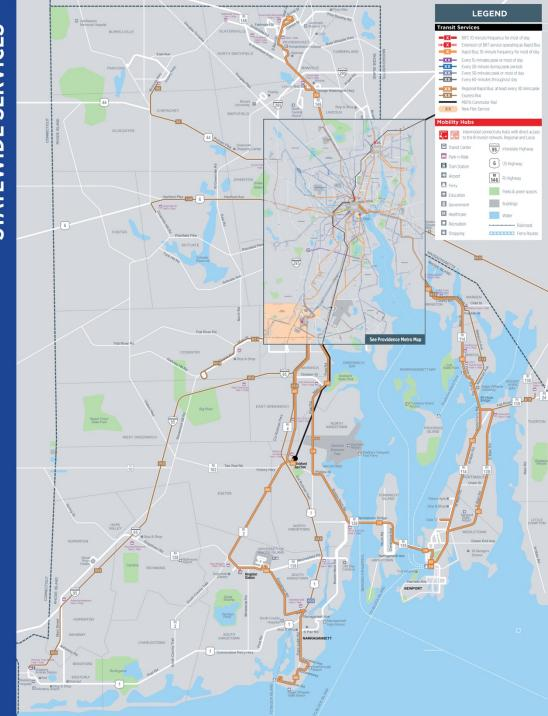
New route: N14 Coventry-Providence







SCENARIO 2

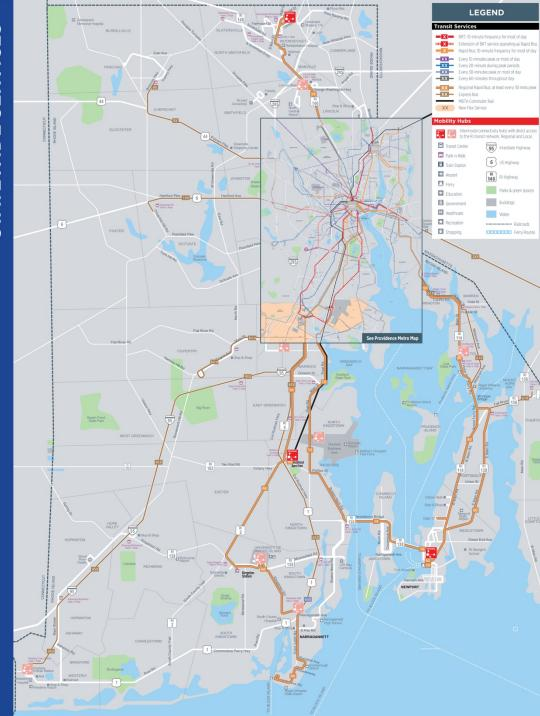




S2: MOBILITY HUBS

20 mobility hubs8 regional hubs12 community hubs













S2: FLEX ZONES

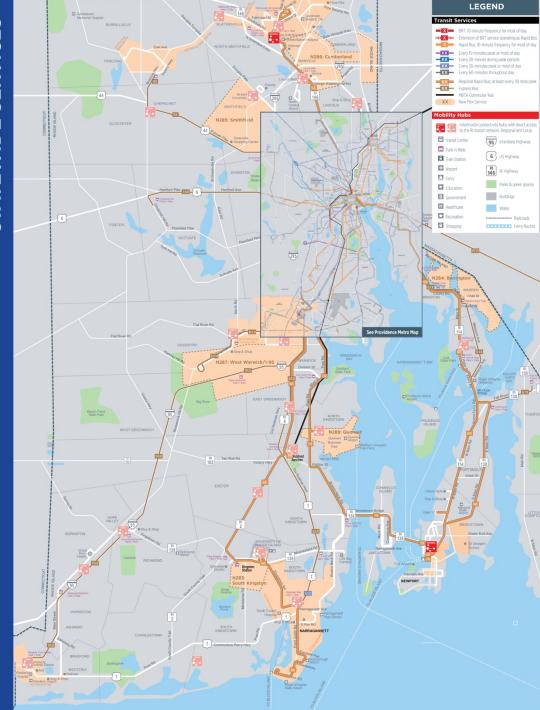
App-based reservation and fare payment

Expand capacity of existing services to accommodate demand

Add Saturday service

Expand service to new areas where ridership would be at least four passengers per vehicle hour

IMPROV **SCENARIO 2**









SCENARIO 3: COMPREHENSIVE STATEWIDE NETWORK





S3: HIGH CAPACITY TRANSIT

2 LRT Lines

N1 Central Falls -TF Green via CCRI/Warwick N2 Olneyville Square -East Providence

1 BRT Route

N5 Providence Station-TF Green Airport via Eddy

11 Rapid Bus Routes

Southern part of R-Line

1 Hope St

20 Elmwood Ave

27 Broadway - Manton

28 Broadway - Hartford

31 Cranston St

50 Douglas St

56 Chalkstone Avenue

78 Beverage Hill - E Providence

92 RI College - Eastside

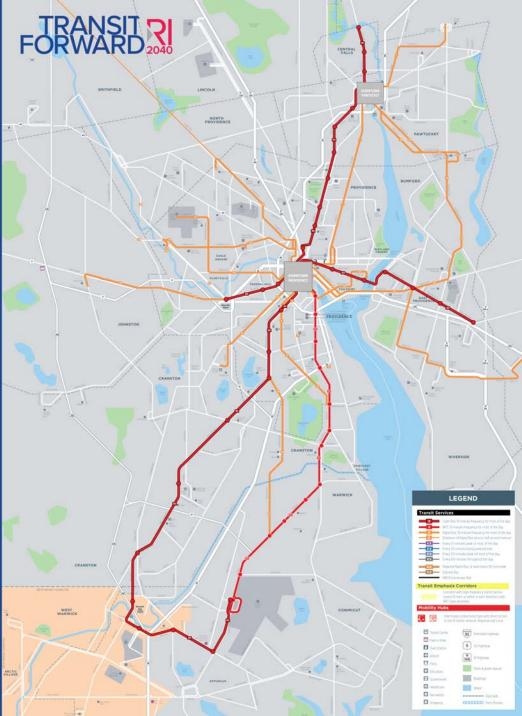
N11 Cranston/Park Ave







SCENARIO 3 | COMPRI





S3: FREQUENT TRANSIT NETWORK

21 Total Routes

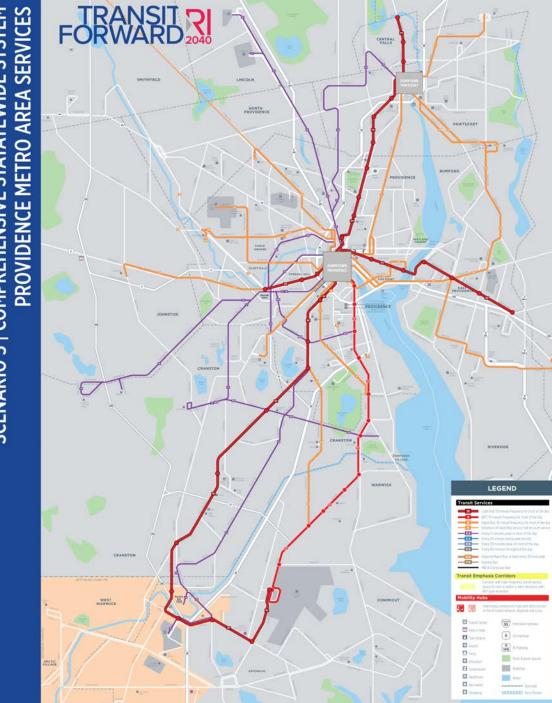
2 LRT lines

1 BRT line

11 Rapid Bus Routes

7 Frequent Local Routes













S3: MORE FREQUENT SERVICE FOR LONGER HOURS

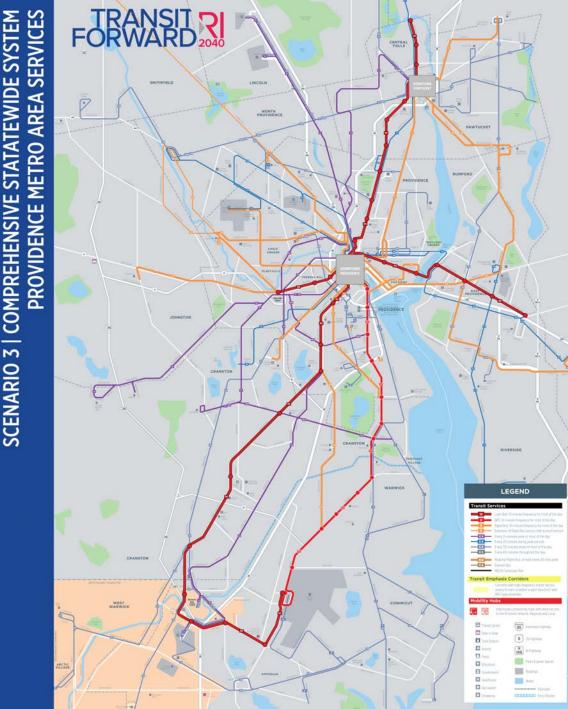
Increase service on local routes:

Major increases in frequency

Major increase in spans

Weekend service on all local routes













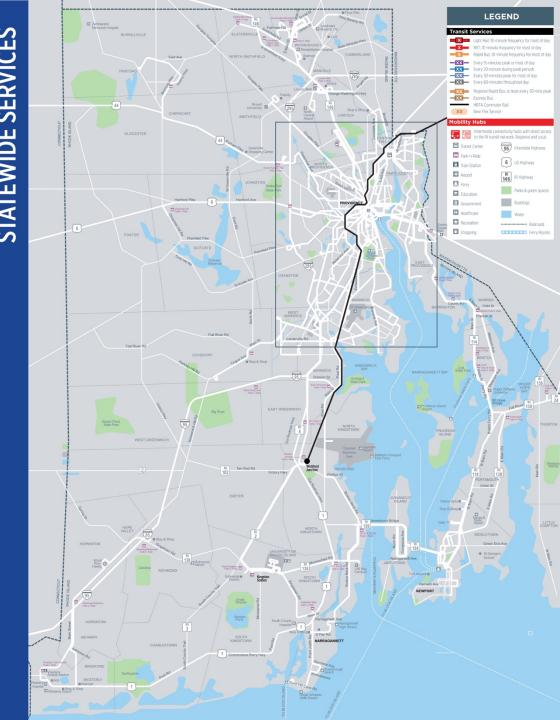
S3: COMMUTER RAIL

Faster service to Boston

- Same as Scenarios 1 and 2
- Combination of measures to reduce
- Providence-Boston travel times to less than 60 minutes, which could include:
 - High level platforms and level boarding
 - All door boarding and alighting
 - Use of DMUs or EMUs
 - Express trains

NSIVE STATEWIDE SYSTEM

SCENARIO 3 | COMPREHENSIVE











S3: COMMUTER RAIL

More frequent service to Boston

Weekday service:

Every 15 mins all day to Providence Station

Every 15 minutes peak/30 minutes off-peak to all other stations except Wickford Junction

10 round trips per day to Wickford Junction

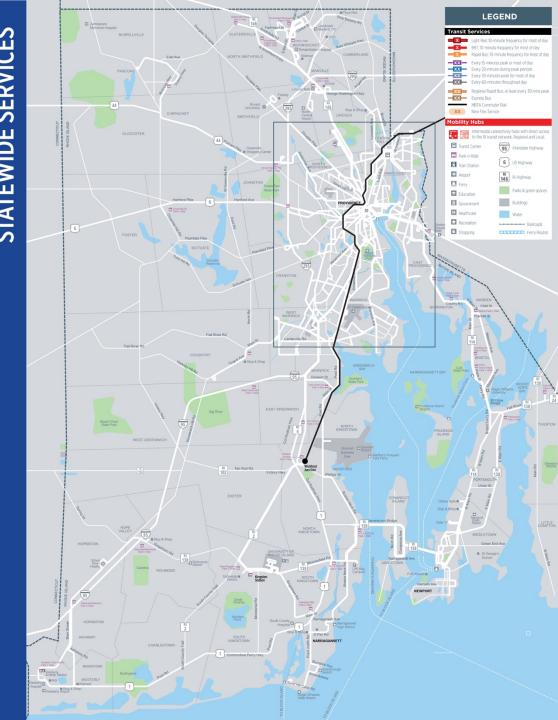
Weekend Service to TF Green

Cross-honor fare with Amtrak to provide more frequent service

New Amtrak Station at TF Green



SCENARIO 3 | COMPREHENSIVE











S3: REGIONAL RAPID BUS & EXPRESS ROUTES

Regional Rapid Bus

4 routes:

14 West Bay

54 Lincoln - Woonsocket

60 Providence – Newport

66 URI - Galilee

Express Bus

Minimum of five AM inbound trips, five PM outbound trips, and hourly midday service

Bus on shoulder operations

New route: N14 Coventry-Providence

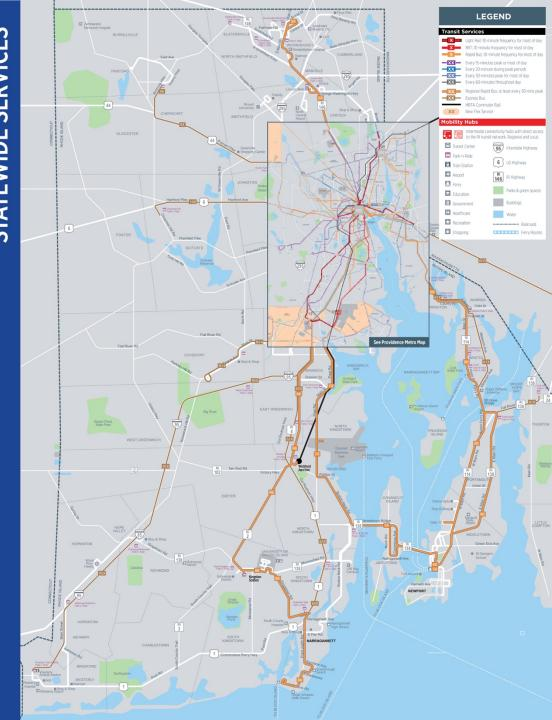






SIVE STATEWIDE SYSTEM STATEWIDE SEDVICES







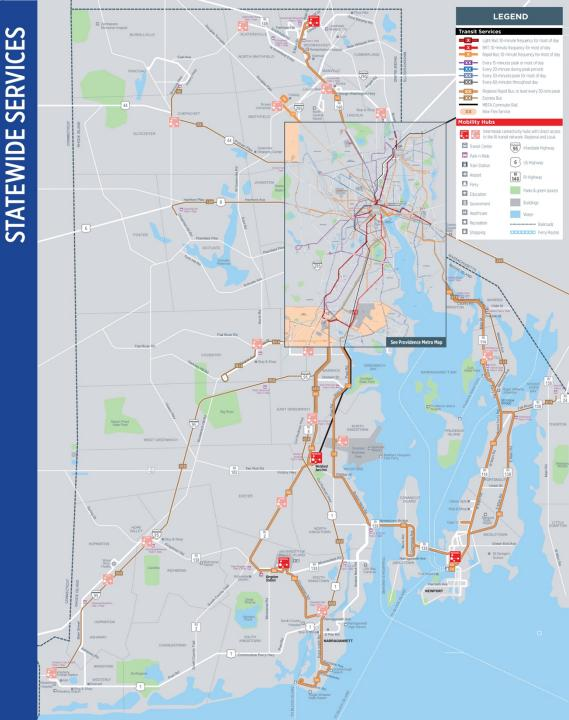
S3: MOBILITY HUBS

49 mobility hubs

9 regional hubs

39 community hubs (in all municipalities)

SCENARIO 3 | COMPREHENSIVE STATEW











S3: FLEX ZONES

App-based reservation and fare payment

Expand capacity of existing services to accommodate demand

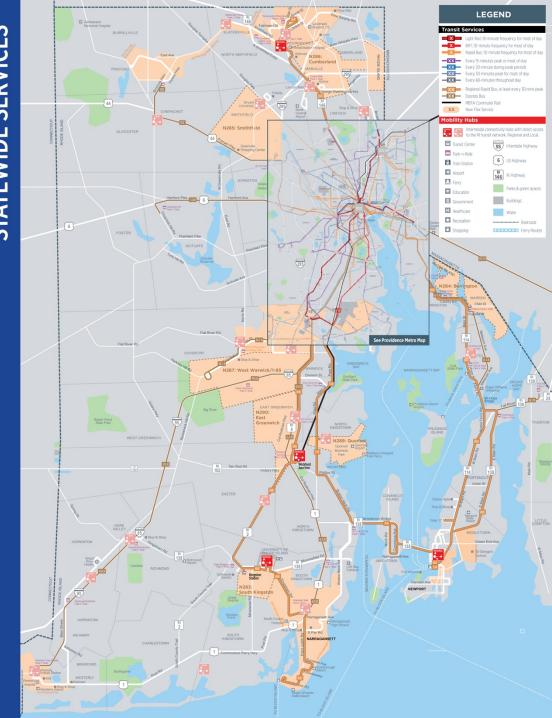
Add Saturday and Sunday service

Expand service to new areas where ridership would be at least four passengers per vehicle hour

Develop funding program to support municipally operated services

VE STATEWIDE SYSTEM STATEWIDE SEDVICES











QUESTIONS AND COMMENTS

