# DOWNTOWN TRANSIT CONNECTOR (DTC).... coming soon

## **More Bus Service**

A bus every 5 minutes or better in each direction between the Hospital District, Jewelry District, Downcity, Kennedy Plaza and the Providence MBTA/Amtrak Station.

8 RIPTA routes will be extended to serve the DTC:

3 Warwick Ave. 6 Prairie Ave/R.W. Zoo 50 Douglas Ave/Bryant U. 51 Charles St/CCRI Lincoln 55 Admiral St/PC 58 Mineral Spring Avenue 62 URI/South Kingston 72 Weeden St/Central Falls

Routes 1 and 92 will also serve some DTC stops.

Bus trips to the Hospital and Jewelry Districts will more than double by 2019.

## Innovation and Education

9 colleges and universities will have one seat rides to Providence's innovation and medical districts once the DTC opens: URI, Bryant, PC, Brown, JWU, RIC and CCRI campuses in Lincoln, Warwick and Providence.

## **Fewer Transfers**

Hospital District employees will have oneseat rides to work from Smithfield, Lincoln, Central Falls, Pawtucket, Cranston, North Providence, South Providence, Warwick and South Kingston.

Visitors to Roger Williams Park and residents of South Providence will have one-seat rides to and from the Providence MBTA/ Amtrak Station.



The DTC is part of a shared RIPTA and City vision for better transit service through Downtown Providence. It is funded in part through a \$13 million federal grant.



# DOWNTOWN TRANSIT CONNECTOR (DTC).... coming soon

## **DTC Stops**

- Providence Train Station
- Kennedy Plaza
- Dorrance Street
- Dyer/Ship Street
- Eddy/South Street
- Hospital District

Most stops will have shelters. All will have seating and real time digital displays.

At Kennedy Plaza and the train station, the DTC shelters will be integrated with other planned transit center improvements.

## **Transit Priority**

Dedicated bus lanes along certain segments and extended green lights for buses (as used on the R-Line today) will increase the reliability of service. Some parking spots will be removed.

### Bike and Pedestrian Features

Separated bike lanes will be added along Exchange Street. The City of Providence will be installing bike share stations near DTC shelters and throughout downtown.

New crosswalks, curb bump-outs and wider sidewalks will improve safety near DTC stops. The Ship Street stop will be adjacent to the Providence River pedestrian bridge opening in 2018 and will intersect with City Walk, a planned 8+ mile recreational pathway connecting Providence neighborhoods.



Rendering of planned DTC stops on Dyer Street at Ship Street, near Wexford and the future waterfront park

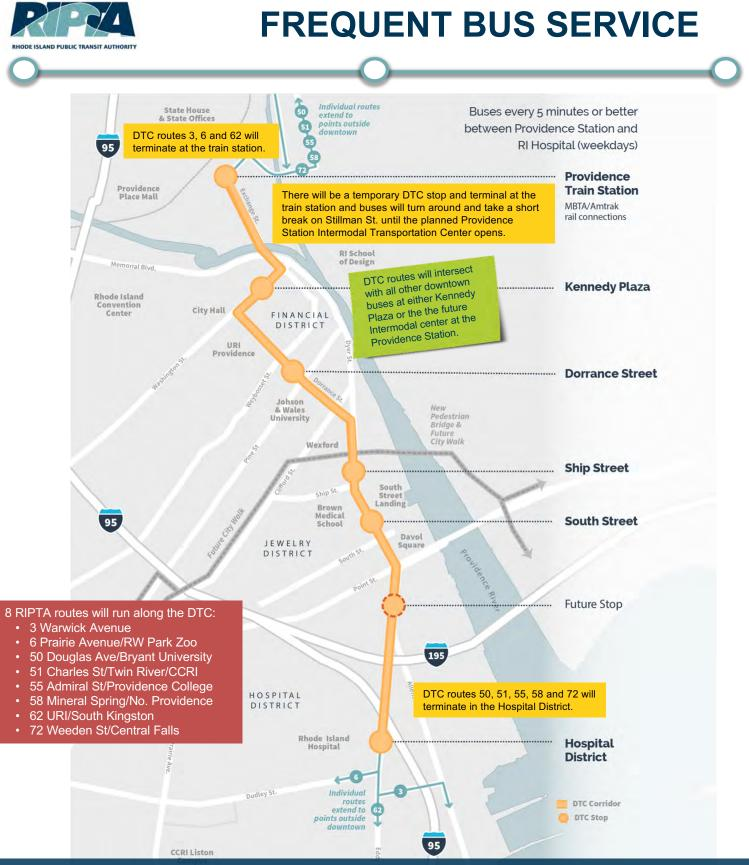




## JOIN OUR MAILING LIST

Visit **www.RIPTA-DTC.com** for more information and to sign up for construction updates and other announcements.





# **Service Benefits**

#### **5 Minute Frequency**

- Buses will run every 5 minutes or better between RI Hospital and the Providence Train Station.
- Those traveling to and from destinations along the corridor have short waits and no need to consult a schedule.

#### More Reliability

Transit signal priority and bus lanes will help keep buses on schedule.

#### Fewer Transfers

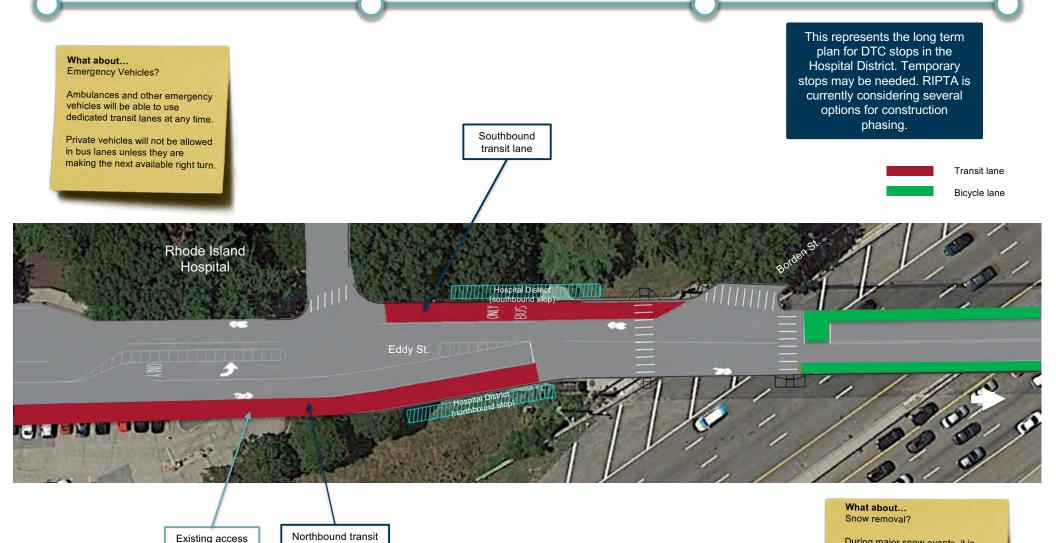
- Residents of So. Providence will have oneseat rides to the train station.
- Hospital workers from N. Providence, Central Falls, Lincoln and other points north will have direct rides to work.
- Tourists arriving at the train station have convenient service to RWP Zoo.

#### More Service to Employment Areas

- Service to the Hospital and Jewelry Districts will more than double over today's levels.
  Innovation & Education
- With the DTC, 9 colleges and universities will have direct transit links to Providence's innovation and medical districts.



# **HOSPITAL DISTRICT**



lane

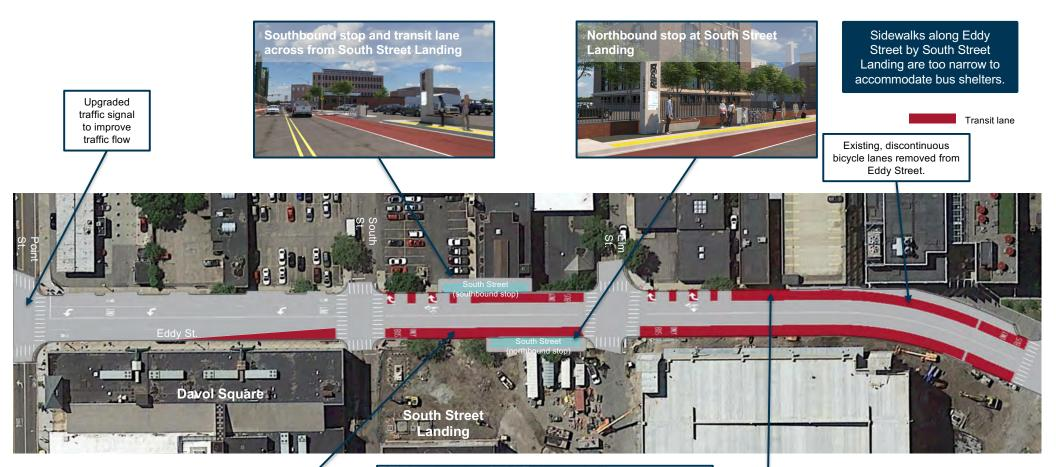
to parking lot

relocated

During major snow events, it is acknowledged that general traffic lanes receive top priority and that snow may need to be stored in the bus lane and parking lanes. During these periods, the bus lane may be temporarily impassable and buses will use the general traffic lanes. At a minimum, snow will be cleared from the areas around bus stops.



# **EDDY STREET AT SOUTH STREET**



#### What about ... traffic in this area?

Northbound

transit lane

Point Street handles much traffic during peak travel hours, with cars coming to and from the Hospital and Jewelry Districts. Signals will be upgraded and retimed to help the flow of traffic. Dedicated bus lanes will stop north of this intersection in order to preserve existing turning movements and the capacity of existing driving lanes.



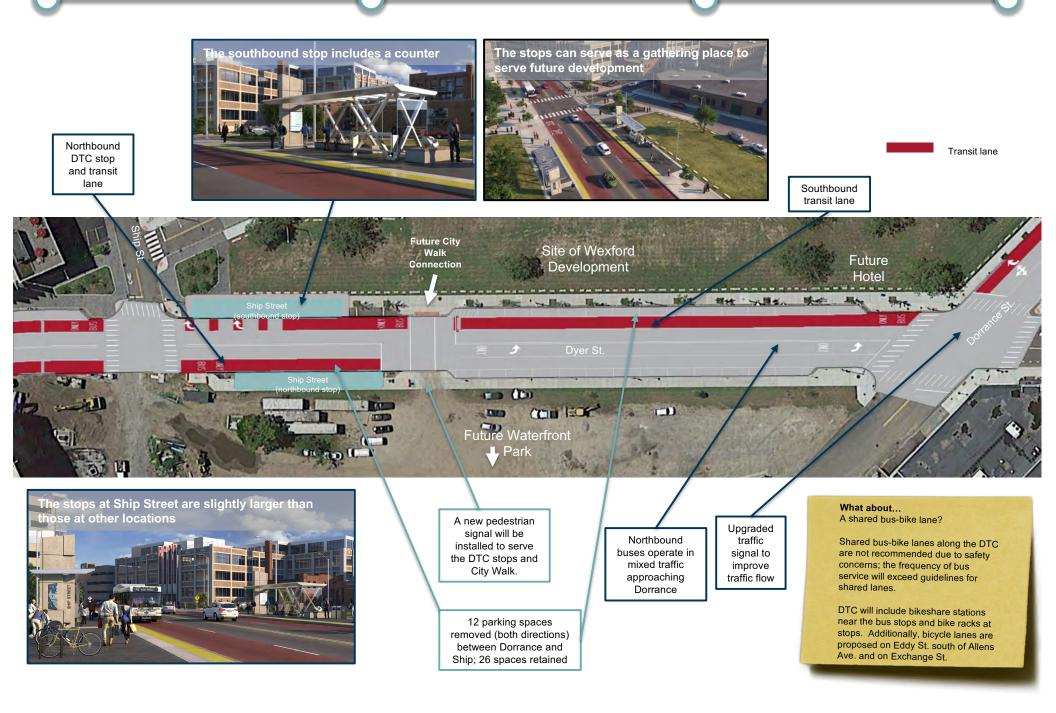
Southbound transit lane

Why is ... this DTC stop so close to the one on Eddy Street at Ship Street?

The stops will be about 600' apart, which is typical for urban bus stops. Originally, a second Jewelry District stop was planned south of Point Street, on Eddy near Allens Avenue. But, due to the lack of development and activity in that area, RIPTA and the City decided it would be more effective to place the stop near the Nursing Education Center, Davol Square other active destinations.

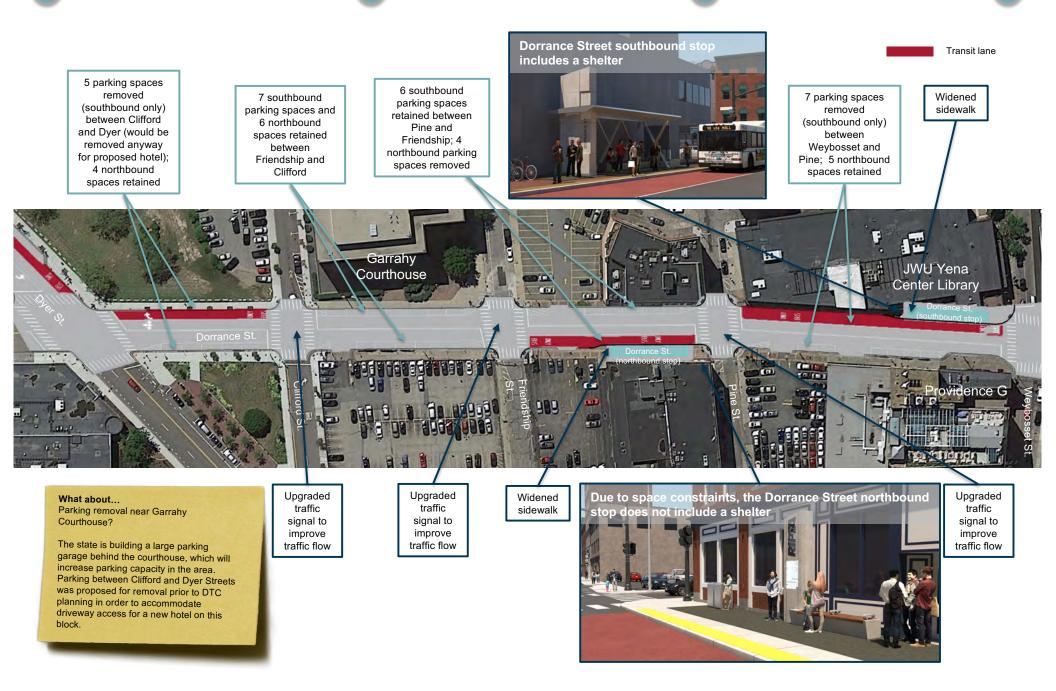


# **DYER STREET AT SHIP STREET**



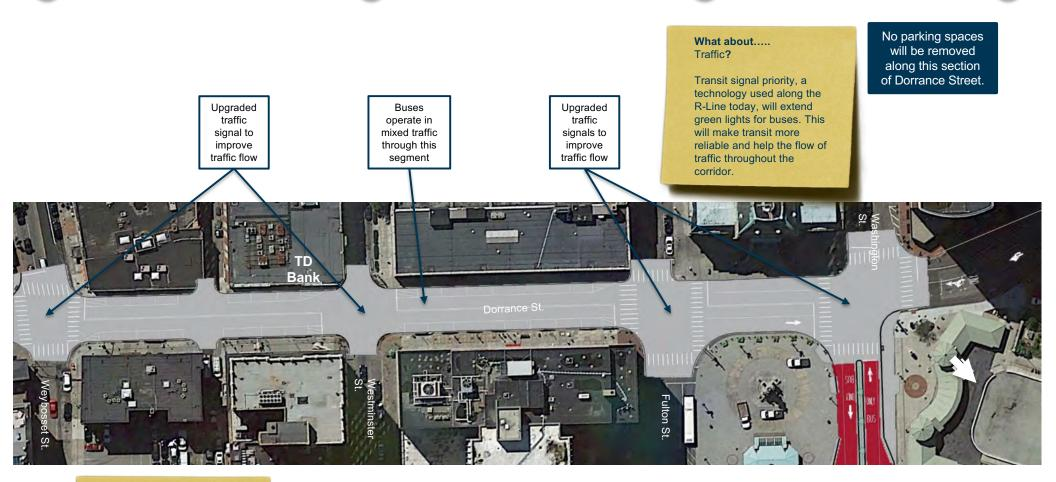


# **DORRANCE STREET**





# **DORRANCE STREET**



#### What about... Bus lanes on Dorrance Street?

Transit lanes are not included on the most narrow portions of the corridor, retaining on-street parking as a buffer between vehicles and pedestrians. Several segments of the corridor include widened sidewalks to create more space between pedestrians and buses.



# **KENNEDY PLAZA**



East Approach will be closed to bus traffic as part of the City's long term vision for Kennedy Plaza.



Transit lane



Why are...... buses shown running both directions through Kennedy Plaza?

As part of the City's long term vision for a more vibrant, active Kennedy Plaza, all RIPTA service will eventually run on Washington Street in a two-way, bus-only transitway.

This transformation will not be complete until a new Providence Station Intermodal Transportation Center is built.

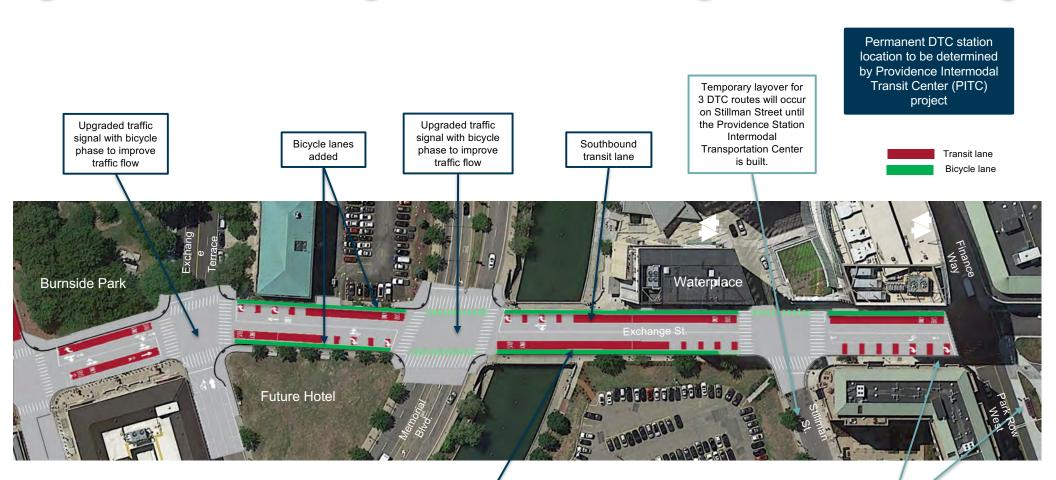


What about...... Other bus service in Kennedy Plaza?

RIPTA will operate the DTC and other bus routes through Kennedy Plaza. The consolidation of bus berths onto Washington Street will be enabled by the shifting of driver layover to the future Providence Station Intermodal Transportation Center — but Kennedy Plaza will still be served and DTC riders will be able to connect to other bus routes.



# **EXCHANGE STREET**



#### Where will...... Bike share stations be located?

The DTC project has contributed funding to support the City's electric-bike share system, launching in 2018. Bike share docking locations are not yet finalized, but will likely include Providence Station and others near other DTC stops.



Northbound transit lane What about...... Maintaining DTC service during Waterfire?

RIPTA and the City are working to ensure DTC service can operate on Waterfire nights and during other special events. DTC buses will use the R-Line stop on Park Row West and layover on Stillman Street. Once the Providence Station Intermodal Transportation Center is built, DTC operations will move into the new facility.



# **SHELTERS & OTHER STOP AMENITIES**

DTC stops will have unique shelters to "brand" the service as frequent and reliable. Other features will help create a safe, welcoming space for riders.



Stop with totem, display screen, trash bin and bike rack — South Street





## Shelters

- · Most DTC stops will include a shelter with seating
- Some sidewalks are too narrow for a shelter:
  - Dorrance Street (northbound stop)
  - South Street (both directions)
- Shelters at Ship Street will be larger and have leaning rail with counter

## **Other Features**

- · All stops will have:
  - Seating
  - Large totems with information display screens
  - Trash bins
  - Lighting at night
- · Many stops will have:
  - Bike racks
  - · Bike share stations in the vicinity

## **Pedestrian Safety Enhancements**

- Curb bump outs
- Wider sidewalks
- · Improved crosswalks
- Updated pedestrian crossing signals

# Shelter lighting — Dorrance Street

Example of a bike station (to be located near DTC stops)







# **INFORMATION DISPLAYS**

# Digital information displays will be available at each DTC stop. Post a sticky note to tell us: **What type of information would be most helpful to you?**

# **Digital information displays**

- · Providing bus schedules and real time arrival data
- "Non-transit" information can also be shared
- · Easily changed/updated for special events
- · Embedded and inset within totems to limit damage



# What information would you like to see displayed?

Examples include:

- · Weather updates or local news?
- Service alerts / safety information?
- · Community events and activities?
- Wayfinding information?



Community Events & Activities





LINK	SERVICE A	LERT
The MTAPD has ter Station due to wear advised to delay the All service betweer Jamaica is suspen weather-related sig cross-honoring at Penn. Additionally Branches suspeno Beach Branch.	ther-related conditi eir travel via Penn ! n Penn Station, Atla ded in both directio nal trouble. NYC Tr Jamaica (Sutphin-A Port Washington, V	ons. Customers are tation at this time, thic Terminal and ns due to ansit is rcher) for service to Vest Hempstead

Service Alerts



# CONSTRUCTION

# Anticipated Construction Timeline

(subject to change based on actual bids received and contract award)

#### Summer to Construction begins (phased Fall approach) 2018 Utility and curb work and sidewalk reconstruction is initiated south of Kennedy Plaza Foundations are constructed for shelters south of Kennedy Plaza Winter · Limited construction activity will 2018 - 2019 occur in the winter months Installation of canopies and benches south of Kennedy Plaza Spring to City begins work to convert Kennedy Summer Plaza to 2-way bus only transit way 2019 Traffic signal work complete Roadway and sidewalk work complete DTC shelter installation complete All signage and pavement markings complete Fall 2019 **DTC Construction Complete** Providence Intermodal Transit Center **Future** opens, with dedicated DTC stops **Milestones** Permanent layover site for DTC buses in on Related Hospital District created **Projects** Kennedy Plaza vision elements

implemented







# Sign up for periodic construction updates at: www.RIPTA-DTC.com

## Will the project be constructed all at once?

A phased approach is intended for construction, to allow for resolution of design details near the southern end of the project in the Hospital District.

# Will bus stops be closed during construction?

There may be temporary minor service detours and shifts in bus stop locations. All RIPTA routes will continue to operate.

## Will sidewalks be closed?

Temporary sidewalk closures may be needed on one side of the street at a time to allow for shelter installation, utility work, sidewalk widening, etc.

## How will local traffic be affected?

Construction activities in the street and sidewalk will be accommodated primarily through temporary parking restrictions and lane use modifications. Some temporary detours may be required.

## How will businesses be affected?

Construction contractors will be required to maintain access to all local businesses during construction.